




Objectives

Develop useful and understandable MRC flood information, and promptly conveyed to the most flood-vulnerable communities; and



Develop tools, methods and protocols, to enable flood-vulnerable populations in LMB to effectively respond to MRC-prepared flood information.





Flood Forecasts/Warnings at the community level



Forecasting is on the mainstream only

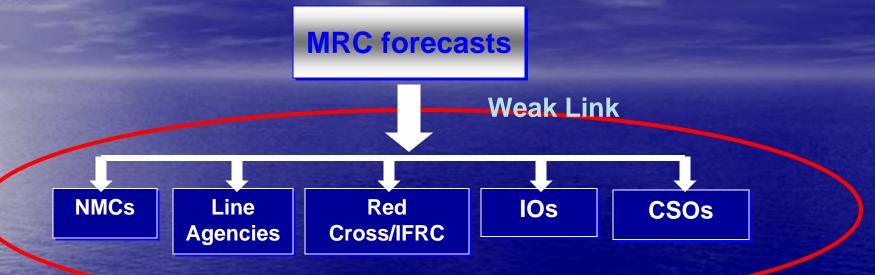
Why Community Flood Forecasts/Warnings?

When will my village/rice field be flooded?

Will my children be in danger?

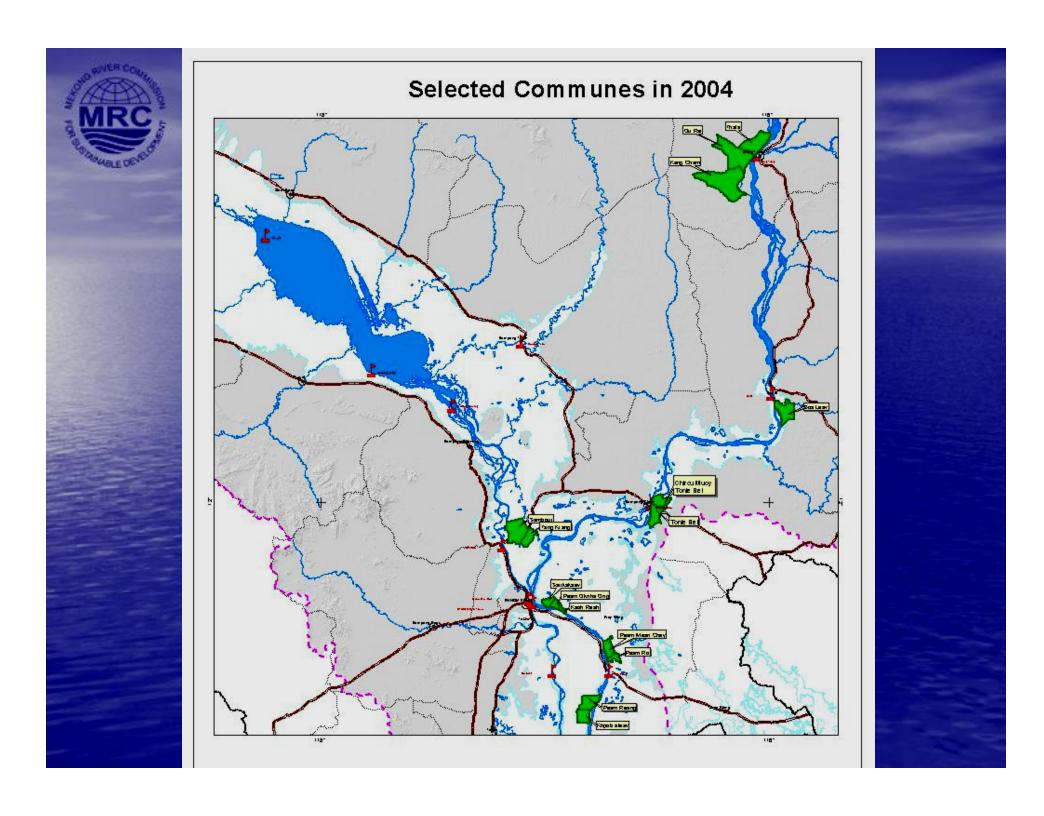


Flood Information Flow from MRC to Communities through its Partners





Vulnerable Communities





Partnering

 American Red Cross / Cambodian Red Cross & ACF had been identified as Implementing Partners





CRC has an extensive networks (National-Community level) and knowhow on CBDP



Community participation





Flood mark installation

FM installation & leveling – conducted Lowest spots at the villages – identified



Village profile

Mekong River

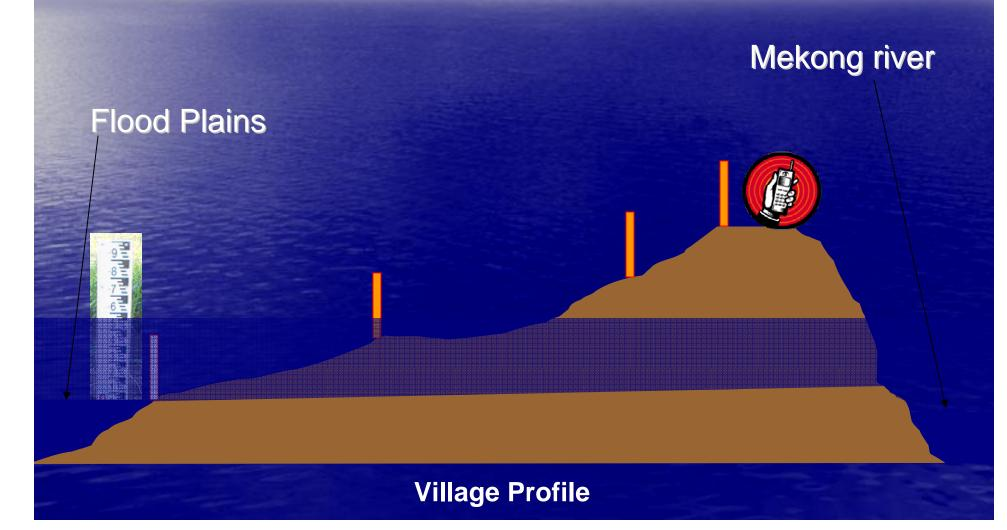


Flood Early Warning

Mekong river Flood Plains **Village Profile**

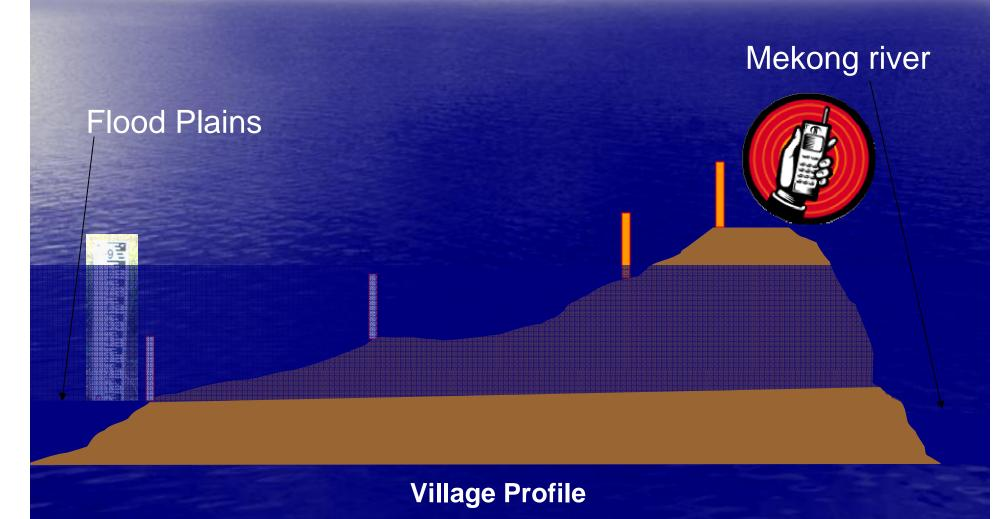


Flood Early Warning





Flood Early Warning





Information flow





12:00 hrs



CRC HQ



14:30 hrs



Field Personnel





Community Feedbacks MRCS/





Cross

American Red







CRC HQ



15:00 hrs



Field Personnel





Community Billboard

Flood Level Information Table

<u> ಆ 161 ಆ 162 ಚಿತ್ರಗಳ ಚಿತ್ರಗಳ</u>

Village **Population**

Area

៤៥០ហិកតា

ผลเชโอ

២០៥៤នាក់

Warning Level '

Warning Level 2

Warning Level 3

	Day Month Year		Water Level at NL st. (meter)	Water Level at Vil. (meter)	Flooded area (ha)
	Yesterday	26.9.03	6 - 9 4	2.18	
	Today	27.9.03	6 - 88	2.16	367
	Tomorrow	28.9.03	6 - 8 5		
f	er Tomorrow	29.9.03	6 - 84		

គំពេទ ផ្តល់ពត៌មាន៩រមុន ពីនិតខិនន់ដល់សហគមន៍ទាយទេគ្រោះ ភូចអាចធំស្លេមេកខ្លួខាចអ្វើកាម ដំណាក់កាលនឹ១ កម្ពុជា ឆិច ឡាន

Project: Provision of Flood Early Warning to Flood-Vulnerable Communities in the Lower Mekong Basin, Phase1, Cambodia and Lao PDR

ឧបត្ថម្ភថវិកាដោយ : OFDA/USAID

ប្រតិបត្តិតំរោងដោយ : លេខាធិការដានគណៈកម្មការទន្លេមេគង្គ

កាកបាទក្រហមកម្ពុជ<u>ា និង</u> កាកបាទក្រហមអាមេរិកកាំង


: OFDA/USAID Funded by

: MRC Secretariat & CRC/ARC Executed by









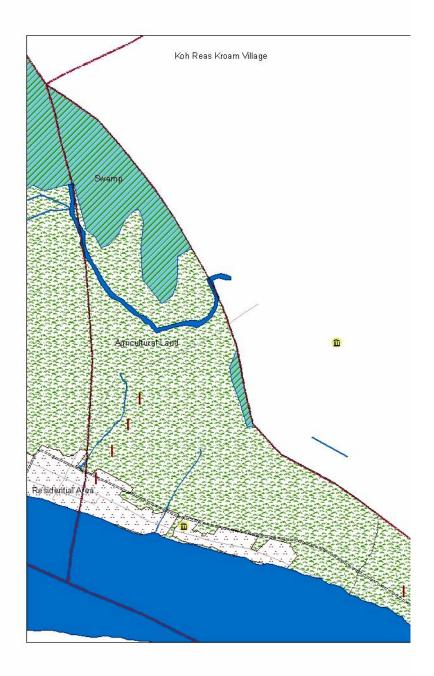


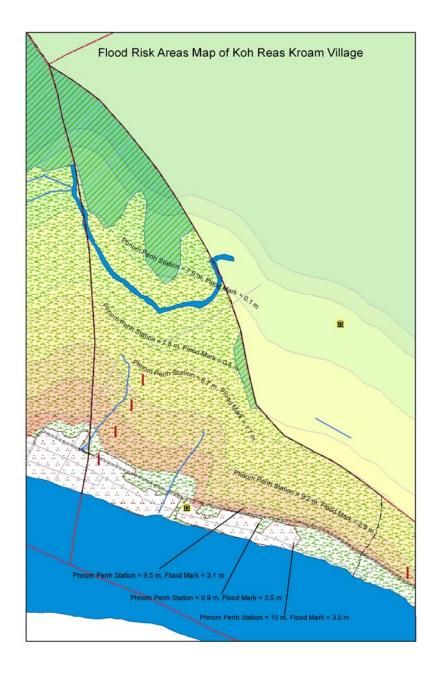
Community Flood Forecasting/Mapping

Community
Flood
forecasts are
made and
disseminated

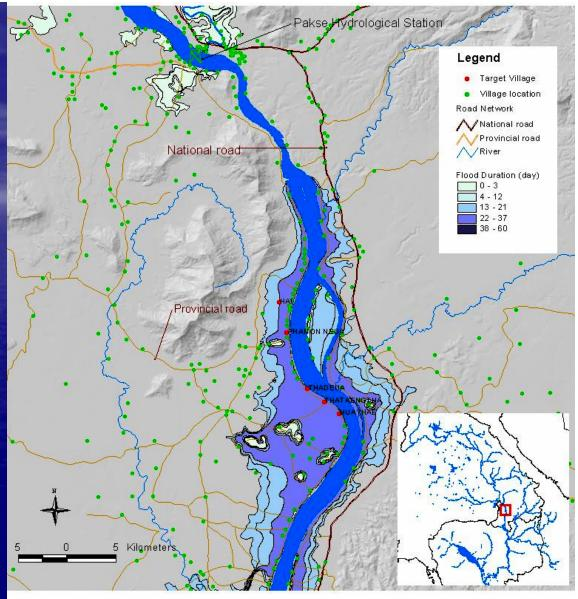
Community
Flood maps
are being
developed











Potential Project Site in Champasack Province These villages have been used for implementing a project of World Vision on CBDM Project

(Flood water is 1.5 meter and duration of 0.5 - 1 month)

The five taget villages are Hai, Pha None Neua, Thadeua, Thateng, and Huayhe



THANK YOU VERY MUCH FOR YOUR KIND ATTENTION







