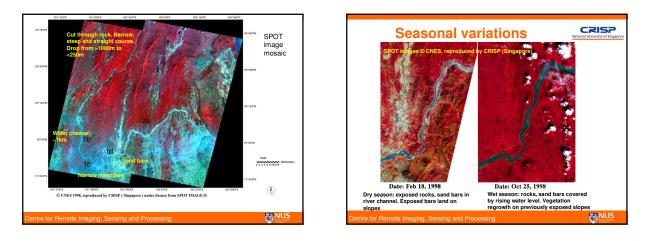
- 1. Monitoring land use change with remote sensing data: Application to sediment yield modeling
- 2. Remote sensing of turbidity and suspended sediment



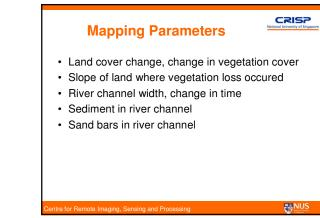


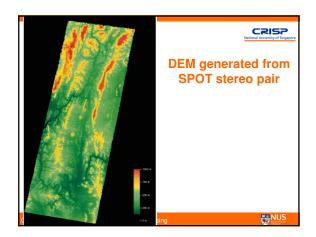



- 1. SC Liew and A Gupta, CRISP, National University of Singapore
- 2. SC Liew, CRISP

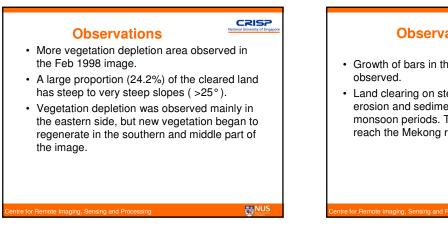
- 1. Monitoring land use change with remote sensing data: Application to sediment yield modeling
- 2. Remote sensing of turbidity and suspended sediment

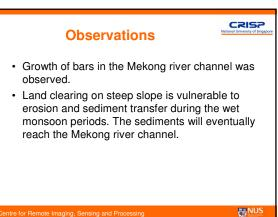















- 1. SC Liew and A Gupta, CRISP, National University of Singapore
- 2. SC Liew, CRISP


- 1. Monitoring land use change with remote sensing data: Application to sediment yield modeling
- 2. Remote sensing of turbidity and suspended sediment







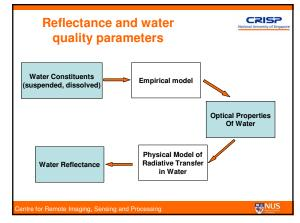


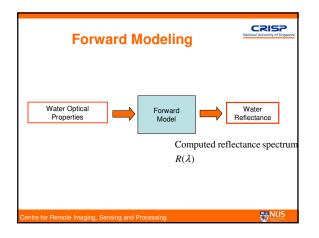


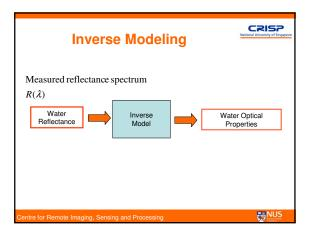
- 1. SC Liew and A Gupta, CRISP, National University of Singapore
- 2. SC Liew, CRISP

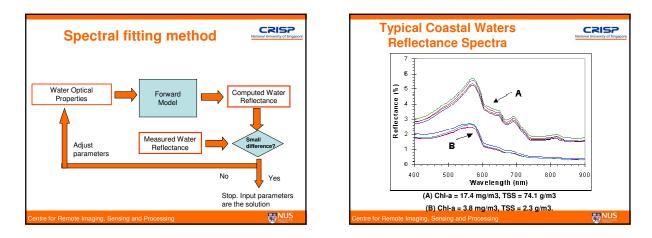
- 1. Monitoring land use change with remote sensing data: Application to sediment yield modeling
- 2. Remote sensing of turbidity and suspended sediment





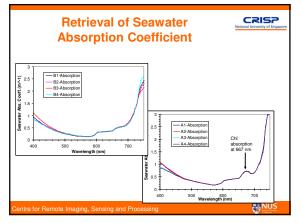


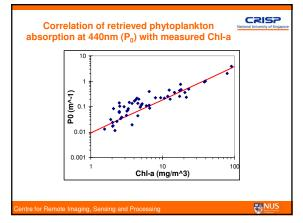


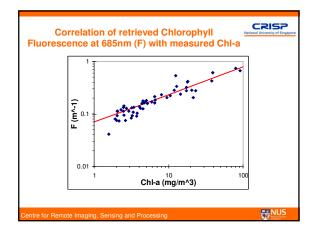


- 1. SC Liew and A Gupta, CRISP, National University of Singapore
- 2. SC Liew, CRISP

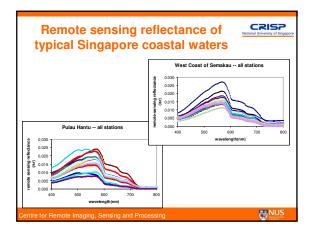
- 1. Monitoring land use change with remote sensing data: Application to sediment yield modeling
- 2. Remote sensing of turbidity and suspended sediment

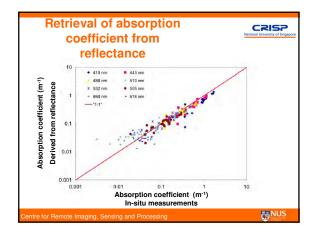








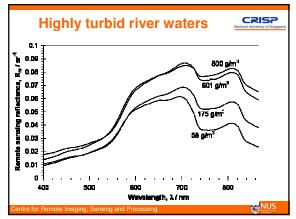


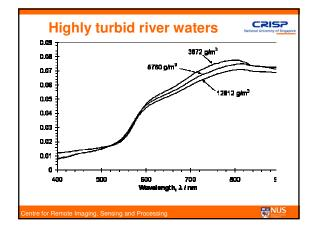


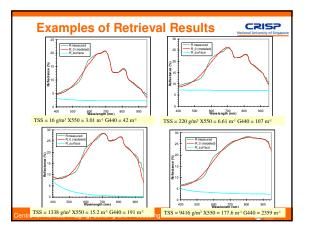
- 1. SC Liew and A Gupta, CRISP, National University of Singapore
- 2. SC Liew, CRISP

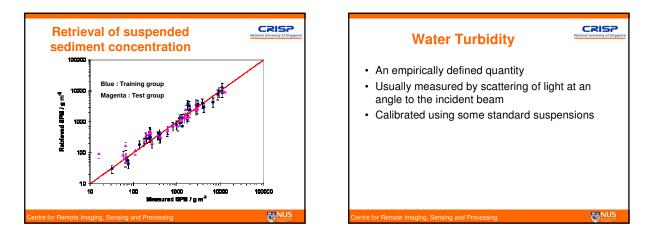
- 1. Monitoring land use change with remote sensing data: Application to sediment yield modeling
- 2. Remote sensing of turbidity and suspended sediment





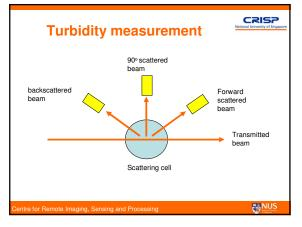


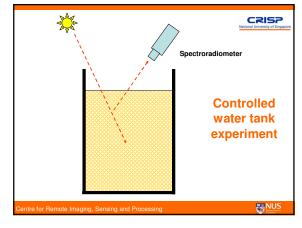


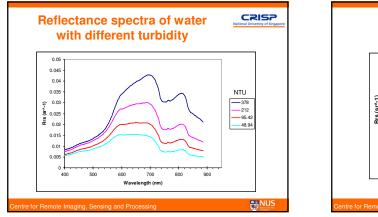


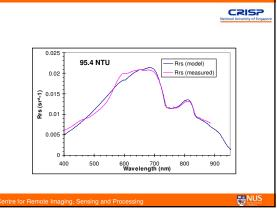
- 1. SC Liew and A Gupta, CRISP, National University of Singapore
- 2. SC Liew, CRISP

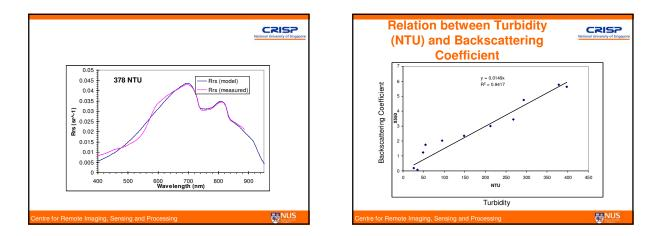
- 1. Monitoring land use change with remote sensing data: Application to sediment yield modeling
- 2. Remote sensing of turbidity and suspended sediment





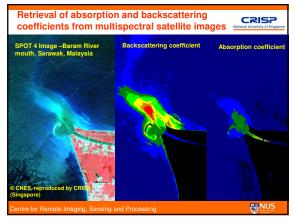


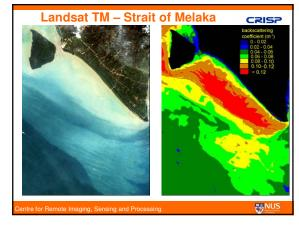




- 1. SC Liew and A Gupta, CRISP, National University of Singapore
- 2. SC Liew, CRISP

- 1. Monitoring land use change with remote sensing data: Application to sediment yield modeling
- 2. Remote sensing of turbidity and suspended sediment





- 1. SC Liew and A Gupta, CRISP, National University of Singapore
- 2. SC Liew, CRISP