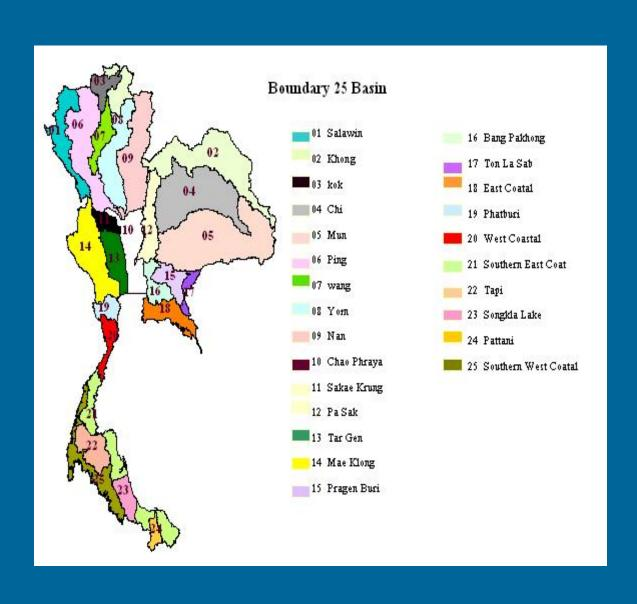


## 25 Basin in Thailand.



## 5 T Region Mae Kong Sub Basin

- LOCATION: Chi and Mun river basin in Northeast of Thailand
- AREA : 120,377 km<sup>2</sup>
- TOPOGRAPHY: Korat Plateau, land lock
- POPULATION: 10.73 million people (in 2003)

Annual income 24,745 Baht /

person

- MAJOR CROPS: Rice, Field crop (sugarcane, cassava, maize and legumes)
- LIVESTOCKS : Cattle , chickens
- FISSHERIES: In natural water resources

#### **Team Works.**

5T Working Group : from Mun & Chi sub - committee
August 2004

- Working Groups: 4 Specific working groups:
  - HSM Working Group : local leader, NGO, and DWR Region 4. August, 2007
  - HSM Working Group Network : upper, middle, and lower area. July 2006
  - HSM Woman Network. April 2007
  - HSM Youth Network. May 2007





## Process & Mechanism for Basin planning.

#### **BDP Phase1**

- Process 1. Sub area Study and Analysis.
- Process 2. Scenario.
- Process 3. Strategies.
- Process 4. Long list of Programes.
- Process 5. Short list of Programes.



#### **Capacity Building**

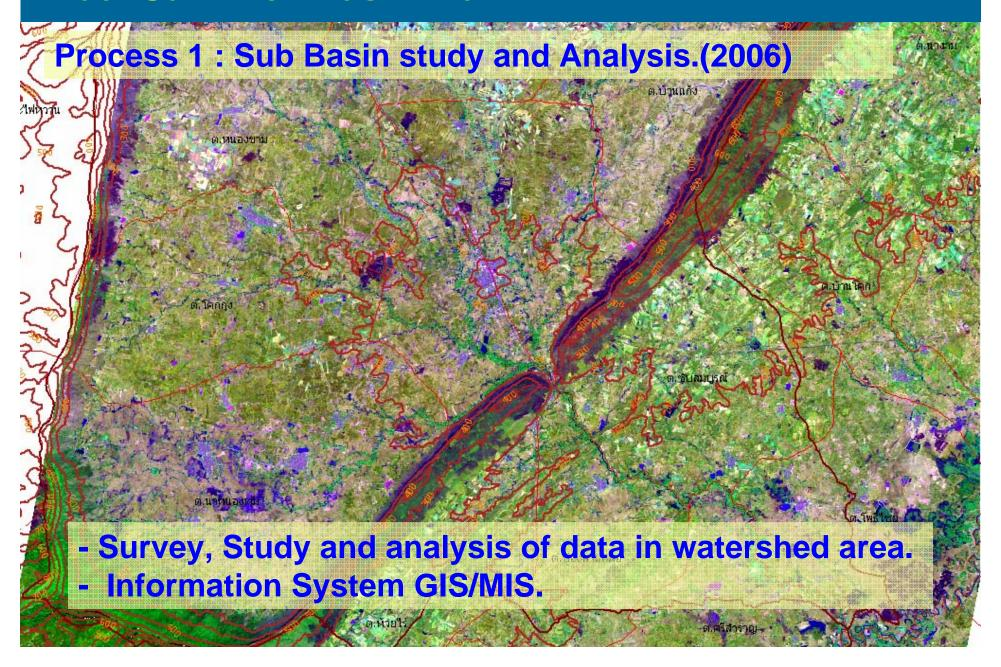
- RBO, WG.
- Stakeholder



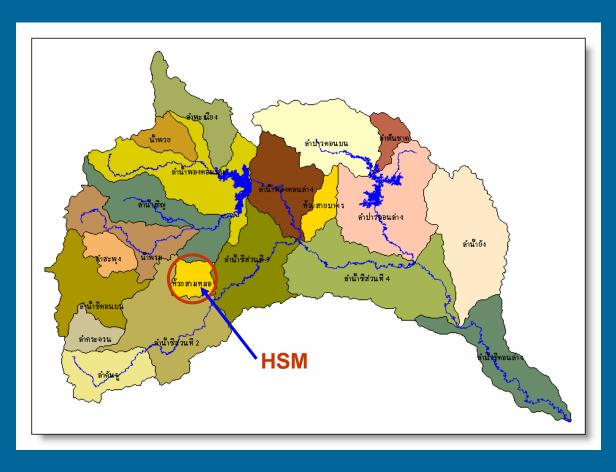
#### **Knowledge Sharing**

- Draft of water Law
- IWRM
  - Transboundary issue
  - etc.

### "Huai Sam Mo" Basin Plan



#### Information for HSM.



HSM: 1 OF 20 SUB-BASIN

OF CHI

BASIN.

(TOPOGRAPHY/:

729 KM<sup>2</sup> OR 455,825

RAIS WATERSHED

**AREA** 

GEOGRAPHY):

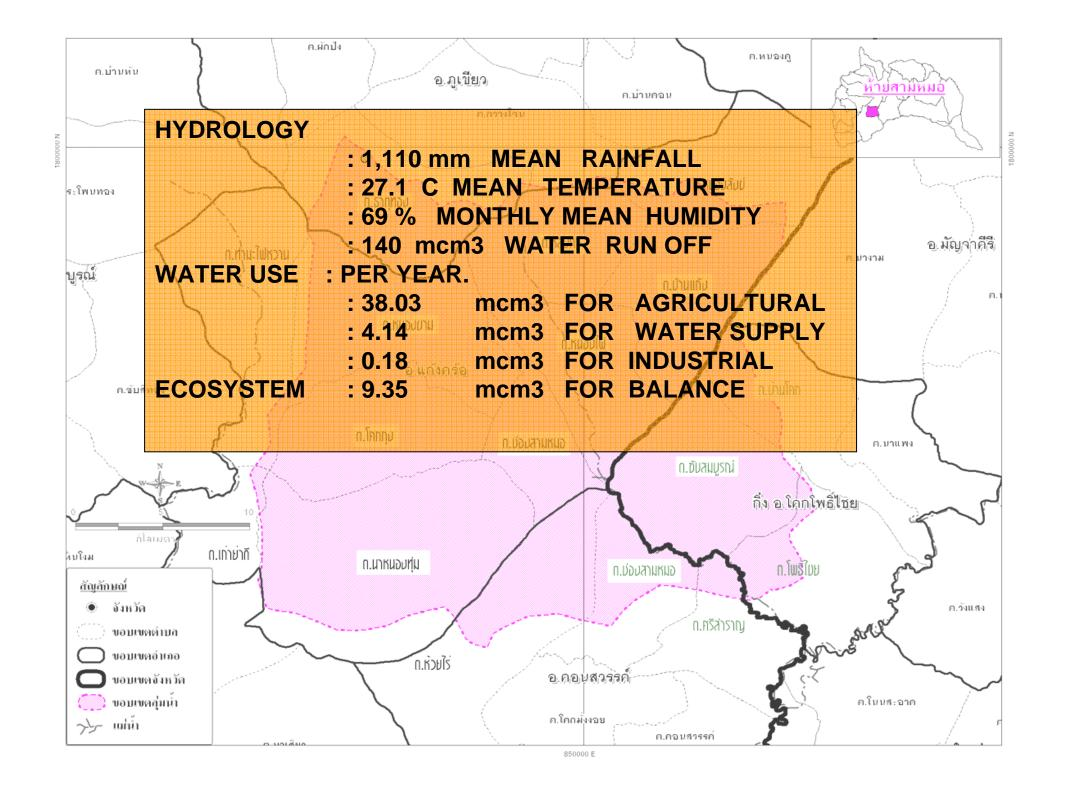
2 RPOVINCES.

4 DISTRICES.

16 SUB-DISTRICES.
POPULATION:
50 072 People 12 130

# LAND RESOURCES AND UTILIZING

- 1 of 20 SUB BASIN IN CHI BASIN
- 729 km2 OR 455,825 Rais FOR WATERSHED AREA.
   FOR AGRICULTURAL, 318,718 RAIS. (69.96%)
- 27,182 Rais FOR IRRIGATION AREA (8.53%)
- 291,536 Rais FOR NON IRRIGATION AREA (91.17 %)
- 94,831 Rais FOR FOREST AREA (20.81%)
- 40,718 Rais FOR COMMUNITY AREAS & ACT. (8.93%)
- 1,358 Rais FOR RESERVIOR AREA (0.30%)



#### **Process 2: Scenario**

- Study from The past understand for present and Look forward for future.
- Vision "Huai Sam Mo has strong local organization for sustainable management of water resource and revitalization of natural fertility using local wisdom and government"





## **Process 3 : Strategy**

#### **5 Strategy plan for HSM:**

- Community water resource.
- Organic farming / career and income.
- Strengthen capacity of RBC
- Local curriculum knowledge and community order.
- Woman and Youth Network.





# Process 4: Long – list of programs and project future (on going).

#### **Community water resource:**

- reservoir network. water supply
- underground dam. zoning area ect.





อ่างงุดโง้ง

อ่างหินลับมีด

- Organic farming / Career and income.
  - Organic fertilize networks.
  - Organic vegetation.
  - Organic rice.
  - Fisheries Organic.

(Organic promotion. /Support by Small Grant of WB)





### Strengthen capacity of RBC.

- Established "Foundation for working group & networks activities :
- To raise young local plants : on going
- Training & Meeting, workshop, study tours for WGSNetwork : on going
- Public relation





## STUDY TOUR ON SUB-AREA 6L































#### Local curriculum knowledge and community order.

- Established Learning Center : ( Station & Mobile ).
- Local curriculum knowledge : already.
  - & University curriculum: on going.
- Local wisdom knowledge & community plan : already.
- Activities





## Woman – Young Network.

- Set up the women network on 24 April 2007.
- Set up the youth network on 26 May 2007.

( Promote the networks for strength power of IWRM. )



















# The End.

## THANK YOU FOR ATTENTION.

